#### **CITI-SENSE**

# Development of sensor-based citizens' observatory community for improving quality of life in cities

24<sup>th</sup> October, 2013, CDMA Building - Rue du Champ de Mars, 21, Brussels.

Citizens' Observatories Project Coordination Meeting

Hai-Ying Liu, Alena Bartonova, CITI-SENSE consortium







#### **Presentation Outline**

- General info of the CITI-SENSE
  - Basic data
  - Objectives
  - CO implementation
- Summary of the work carried out so far
  - Progress to date
  - Barriers encountered/current challenges
- Next steps
- Main dissemination
- Cooperation with other CO projects

#### **Basic data**

Barcelona

**Starting date: 01/10/2012** 

**Duration: 48 months** 

Budget:12M€

Partners: 28 partner organisations from

Europe, Israel, South Korea and Australia

Grant agreement nº: 308524

Project web portal: <a href="http://www.citi-">http://www.citi-</a>

sense.eu

Citizens' observatory central web portal:

http://co.citi-sense.eu

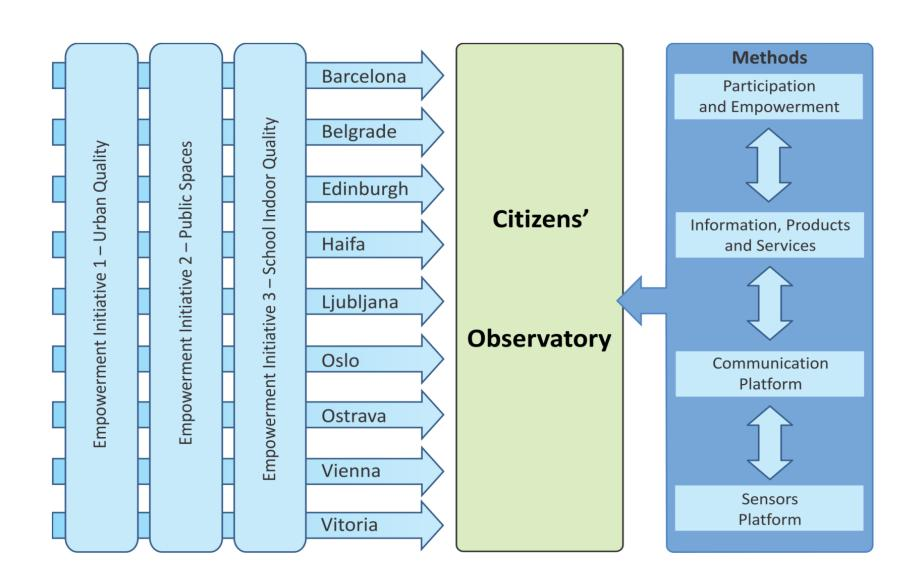


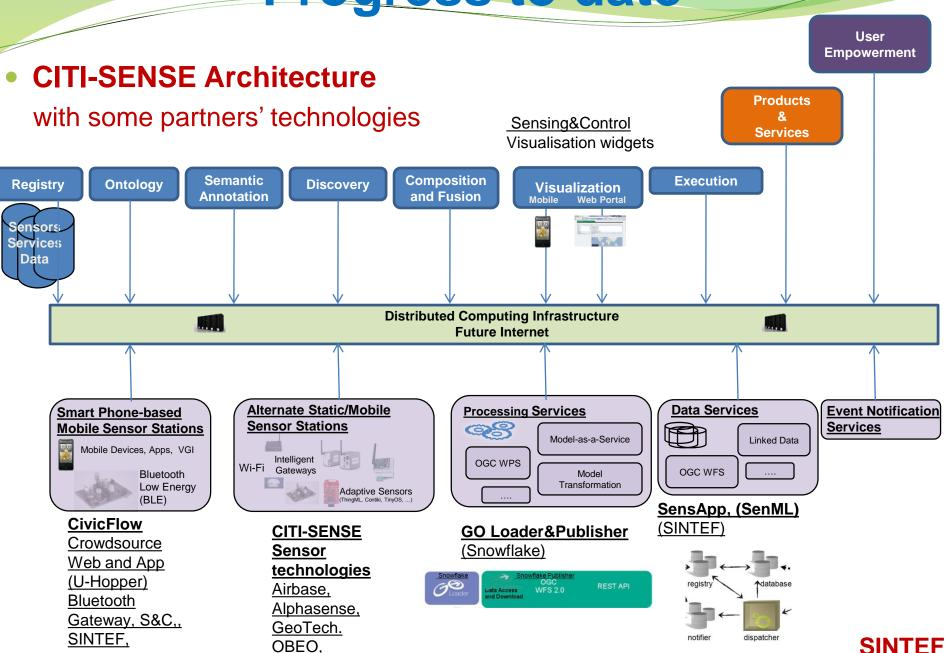
## **Objective**

- To develop Citizens' Observatories to empower citizens to
  - Contribute to and participate in environmental governance
  - Support and influence community and policy priorities and associated decision making
  - Contribute to Global Earth Observation System of Systems (GEOSS)

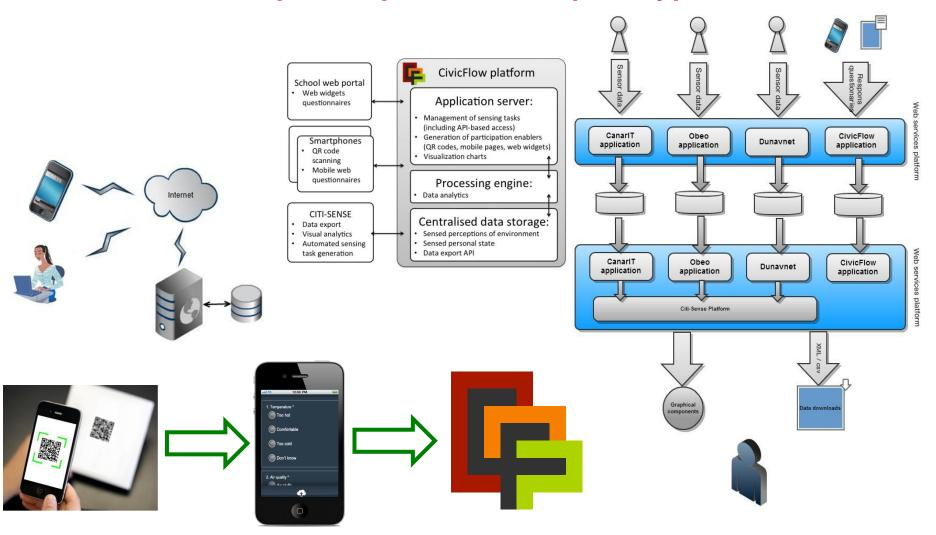


# Citizens' Observatory Implementation





CITI-SENSE E2E pilot implementation prototype –IAQ in school



El Urban Quality (empowerment initiative)



Barcelona (Spain)

Belgrade (Serbia)

Edinburgh (UK)

Haifa (Israel)

Ljubljana (Slovenia)

Oslo (Norway)

Ostrava (Czech Republic)

Vienna (Austria)

Vitoria-Gasteiz (Spain)

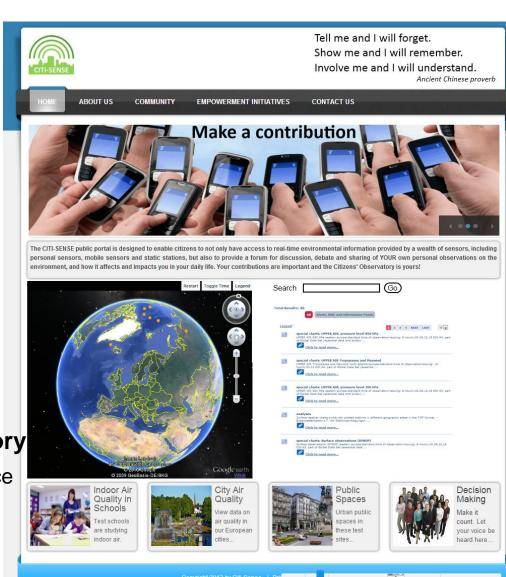
 CO Portal, gateway to the various COs

#### Phase I: current ideas for the CO

- ➤ Main page
- Access to various COs
- Examples of potential user involvement
- Internal review and discussion
  - ✓ Schools WP3b
  - ✓ Urban Air Quality WP2
  - ✓ Pubic spaces WP3a

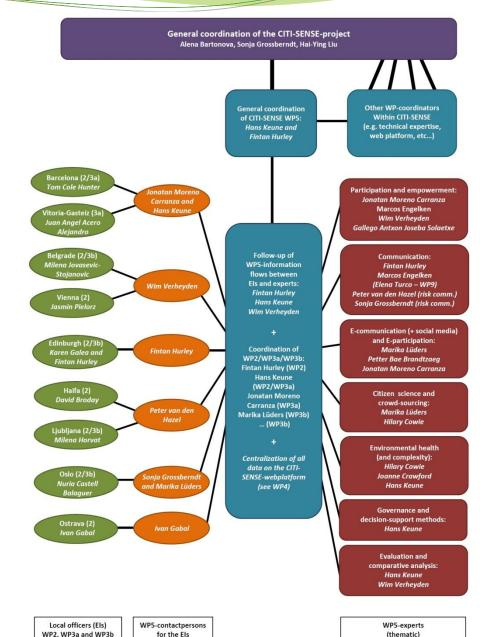
# PHASE II: GEOSS Integration Future ideas for the Citizens Observatory

- Access all project sensor data in one interface
- ➤ Open API enables GEOSS functional integration into CO portal



#### Collaborative participation

Learning organizations in the CITI-SENSE-project Local case studies (Els) WP-teams CITI-SENSE - transdisciplinary research - mutual learning between all stakeholders/participants - advice to all El-cases - learning from their own El-case - learning from all El-cases - learning from other El-cases - advice from WP-teams CITI-SENSE Learning organization WP 1-9 Learning Learning Learning organization organization organization  $EI_1$ •••  $EI_2$  $EI_{x}$ Awareness Results Results Results EI1 EI2 EI, End-results \* Additional iterative cycle (only if relevant), CITI-SENSE for instance focused on raising awareness (extra impact) or on anchoring the local EI and/or monitoring network (after the CITI-SENSE project has ended). Learning organization "CITI-SENSE"



**INBO** 

#### Sensor and sensor platforms

Sensor and sensor platform	Sensor platform type(s)	Basic descriptions and specs (for pilot)	Photos of the platform	End users in the project	Qty	Delivery to end users
provider						
GEOTECH	Static, battery powered 'pod'	NO (ppb) NO2 (ppb) O3 (ppb) CO (ppb) SO2 (ppb) Pressure (mB) Temperature (° C) Relative Humidity (%)		WP2, OAQ, Barcelona WP2, OAQ, Edinburgh WP2, OAQ, Haifa WP2, OAQ, Oslo WP2, OAQ, Ljubljana WP2, OAQ, Vienna WP2, OAQ, Edinburgh WP3a, PS, Vitoria	5 5 6 5 5 5 5 5	End Oct 2013 End Oct 2013
AIRBASE	Static sensors for school indoor/Outdoor & city outdoor networks	CO2/O3,No2, VOC, TSP, Noise, Temp and humidity The device sends every 20 seconds packet of measurements to the server		WP2, OAQ, Haifa WP3b, IAQ, Oslo WP3b, IAQ, Edinburgh WP3b, IAQ, Ljubljana WP3b, OAQ, Oslo WP3b, OAQ, Edinburgh WP3b, OAQ, Ljubljana	5 3 3 1 1	Mid Oct 2013 End Nov 2013 End Nov 2013 End Nov 2013 End Nov 2013 End Nov 2013 End Nov 2013
OBEO	Indoor radon sensor with GSM (type MMR)	Quad band GSM/GPRS capabilities and built-in antenna		WP3b, IAQ, Oslo WP3b, IAQ, Edinburgh WP3b, IAQ, Belgrad WP3b, IAQ, Ljubljana	3 3 3 3	Mid Nov 2013 End Dec 2013 End Dec 2013 End Dec 2013
DNET						
CVUT						
JSI						·
CRIC						CF

## **Current Challenges**

#### Common understanding

- Multidisciplinary
- Terminologies
- Development of Ontologies

#### Citizens participation and empowerment

- Building the bridge between what the user wants and what we can provide
- Need to manage the dialogue well

#### Sensor and sensor platform

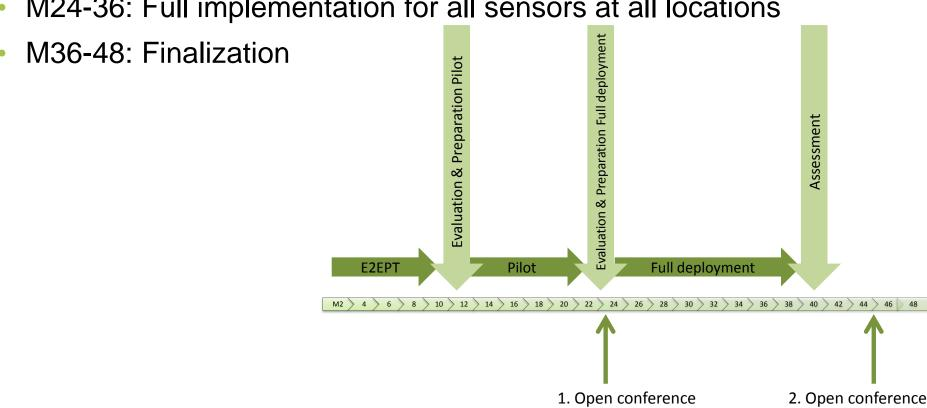
- Sensor provision
  - o to whom
  - for which specific environmental parameters
- We can measure
  - NO2 + O3, NO, CO, H2S, SO2, VOCs (not specific), PM10 and PM2.5
- But we also what to measure
  - NO2, O3 separately; PAH's (e.g., Ostrava); Formaldehyde (IAQ); Ultrafines; Oxidative stress of PMs; Pollen; biophages; Benzene; separate from BTEX.

#### **Barriers encountered**

- Concept of Citizen's Observatories common understanding
- Integration of citizens into the project
- Multidisciplinarity: keeping the project together
- Internal information flow
- Budget: detailed planning technologies «fit for purpose»

## Next steps

- M1-18: E2E prototypes and pilot phase for selected sensors at selected locations
- M18-24: Interim period pilot evaluation
- M24-36: Full implementation for all sensors at all locations



## **Main dissemination**

Elena

## Cooperation with other CO projects

#### Tentative ideas

- CO Infrastructure and architecture sharing
- Approach to integrate citizens
- CO article across the five CO clustering projects
  - Example idea: "Experiences in developing CO in five EU FP7 Projects"
- CO book across five CO clustering projects
  - Example title: "Citizen Observatories: Cross domain collaboration in the EU"
- Other: coordinated social CO media platforms, e.g., CO business page within facebook, CO group on LinkedIn and Flickr, etc
- https://www.facebook.com/int.cit.obs

## Thank you for your attention!

Hai-Ying Liu

WP4: Citizens' observatory

Email: hyl@nilu.no

Skype: seaeagle2007

Project coordinator: Alena Bartonova

alena.bartonova@nilu.no, mob:+971 50 8190064